Join the Adventure!

Special geocaches have been hidden at more than 40 sites throughout the Chesapeake region. All the sites have a connection to Captain John Smith and his voyages of exploration throughout the Chesapeake Bay region more than four centuries ago. When you discover a geocache, record the location, date and code in this passport. The first 400 people who find and record at least 15 geocaches will receive a commemorative, trackable geocoin. Good luck!



For more information, visit:

http://www.smithtrail.net/things-to-do/geocaching.aspx http://www.chesapeakeconservancy.org/smith_geotrail.html

To receive your coin, send your completed passport to:

Captain John Smith Geotrail National Park Service, Chesapeake Bay Office 410 Severn Avenue, Suite 314 Annapolis, MD 21403

NAME		
ADDRESS		
CITY	STATE	ZIP CODE
()		
PHONE	EMAIL	

WWW.GEOCACHING.COM USER NAME

Coins will be awarded on a first-come-first-served basis while supplies last. Only one coin per person with a valid passport. Once your passport is validated, you will be rewarded with a Captain John Smith geocoin. The Chesapeake Conservancy and the National Park Service are not responsible for any lost, stolen, or misdirected mail. Participants are advised to keep a copy of mailed passports.

All geocaches are officially registered on www.geocaching.com. Participants will need to be registered on www.geocaching.com to retrieve the coordinates, other location information, and to log the find with a photo from the cache location. Basic membership registration on www.geocaching.com is free.



The Captain John Smith Geotrail Project is supported by the Captain John Smith Chesapeake National Historic Trail, the Chesapeake Conservancy, the Chesapeake Bay Gateways and Watertrails Network, and the Maryland Geocaching Society. www.smithtrail.net www.chesapeakeconservancy.org www.baygateways.net www.mdgps.org Captain John Smith Chesapeake National Historic Trail National Park Service U.S. Department of the Interior



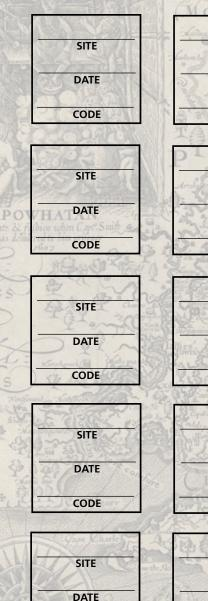
Captain John Smith GEOTRAIL PASSPORT

CAPTAIN JOHN SMI

GEOCACHING LOG

SITE

DATE

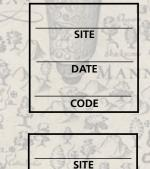



CODE

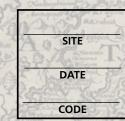
ATT ATT A

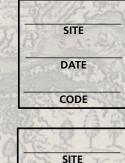
CODE	COD
Portia	SITE
DATE	DATI
CODE	COD
SITE	
CODE	COD
A CAR	3. Saman 19 1/13
SITE	SITE
SITE	
L'ANE C	No BE SA
DATE	DAT
DATE CODE SITE DATE	
DATE CODE	

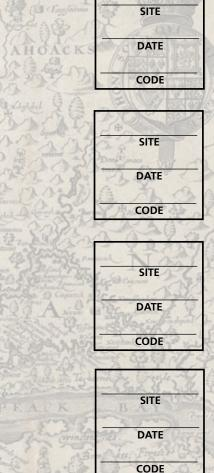
1000







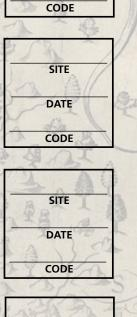




SITE

DATE

CODE



10	户台之		-10
1 fr	SITE	12	1
5_	ERL	Ľ	2
2	DATE		.).
	1 mail	R/	15
5	CODE	3	5
535	Sile A	n.	

2	Gunter Herrout St
E	SITE
R	DATE
3	5-2A
R	CODE

VGH
DATE
ang in
CODE
TOA
ALP
AIA
SITE
JA BS
DATE
Mar / 1X
CODE

SITE

DATE

CODE

SITE

DATE

CODE

SITE

DATE

CODE

SITE

Visit www.geocaching.com for a complete list of Captain John Smith Geotrail caches.

Visit www.geocaching.com for a complete list of Captain John Smith Geotrail caches.

GEOCACHING LOG

SITE

DATE